

Richmond Park Inventory			
Date	Park	Park Type	Acreage
1900s	- 1920s		
908	Mitchell Neighbourhood Park	Neighbourhood	10.035
1920	Minoru Park	City Wide	65.417
920	General Currie Neighbourhood Park	Neighbourhood	5.413
922	Lord Byng School Park	Neighbourhood	5.540
928	Cambie Field Neighbourhood Park	Neighbourhood	2.987
930s	- 1940s		
939	King George/Cambie Community Park	Community	38.613
943	Sea Island Community Centre Park	Community	0.336
943	Burkeville Neighbourhood Park	Neighbourhood	3.167
944	Steveston Community Park	Community	30.655
946	Sea Island School Park	Neighbourhood	3.440
948	Grauer Neighbourhood Park	Neighbourhood	11.030
948	Palmer/Garden City Park	Neighbourhood	26.667
950s			
952	Richmond HighPark	City Wide	9.138
954	Cook Neighbourhood Park	Neighbourhood	8.690
955	Tait Neighbourhood Park	Neighbourhood	4.920
957	Kidd Neighbourhood Park	Neighbourhood	11.429
959	Gilmore Neighbourhood Park	Neighbourhood	11.020
959	Dixon School Park	Neighbourhood	11.407
959	Errington Neighbourhood Park	Neighbourhood	8.410
959	Garratt Neighbourhood Park	Neighbourhood	4.000
959	Tomsett School Park	Neighbourhood	6.030
960s			<u>'</u>
960	Hugh Boyd Community Park	Community	42.245
960	Ferris Neighbourhood Park	Neighbourhood	7.844
960	Walter Lee School Park	Neighbourhood	12.566
961	Thompson School Park	Neighbourhood	7.800
961	McKay Neighbourhood Park	Neighbourhood	8.338
961	Woodward School Park	Neighbourhood	9.190
963	Kilgour Neighbourhood School Park	Neighbourhood	9.810
964	Manaoh Steves School Park	Neighbourhood	20.403
964	McDonald Beach Park	City Wide	26.142
964	Heather Dolphin Neighbourhood Park	Neighbourhood	2.000
965	Gibbons VLA Park	Neighbourhood	1.810
965	South Arm Park	Community	56.750
965	London/Steveston Neighbourhood Park	Neighbourhood	42.375
966	Debeck School Park	Neighbourhood	7.600
968	Thompson/Burnett Community Park	Community	27.199
969	Bridge School Park	Neighbourhood	5.886
960's	International School	Neighbourhood	3.861

Date	Park	Park Type	Acreage
1970s			,
1970	Richmond Nature Park West	City Wide - Natural Area	106.290
1970	Richmond Nature Park East	City Wide - Natural Area	106.106
1971	McNair School Park	Neighbourhood	21.768
1974	Maple Lane School Park	Neighbourhood	10.989
1974	Quilchena Neighbourhood Park	Neighbourhood	12.139
1974	McCallan Neighbourhood Park	Neighbourhood	3.514
1975	Mariners Village Neighbourhood Park	Neighbourhood	2.234
1976	Morris Neighbourhood Park	Neighbourhood	6.754
1976	Kingswood Neighbourhood School Park	Neighbourhood	8.140
1976	Brighouse Athletic Park	City Wide	7.841
1978	Rideau School Park	Neighbourhood	10.729
1978	Marrington Neighbourhood Park	Neighbourhood	2.369
1979	Albert Airey Neighbourhood Park	Neighbourhood	3.616
1979	McKinney Neighbourhood Park	Neighbourhood	9.888
1979	Westwind Neighbourhood Park	Neighbourhood	13.210
1970's	Miller Park (YVR, soccer field)	Neighbourhood	3.200
1970's	Templeton Field (YVR, former rugby field)	Neighbourhood	6.970
1980s			
1980	Blundell Neighbourhood Park	Neighbourhood	28.620
1980	Woodwards Landing	City Wide	6.238
1981	Diefenbaker Neighbourhood Park	Neighbourhood	10.820
1981	Steveston Town Square	City Wide	0.202
1981	London Farm	City Wide	4.060
1981	Sandiford Tot Lot	Neighbourhood	0.951
1981	Parklane Neighbourhood Park	Neighbourhood	4.746
1982	Tiffany Neighbourhood Park	Neighbourhood	0.243
1984	Bath Slough Trail	City Wide Trail	3.400
1985	Horseshoe Slough Trail	City Wide Trail	
1986	Honda Park (private)	City Wide	
1986	Brighouse Neighbourhood School Park	Neighbourhood	12.985
1987	5th Avenue Road End Park	Neighbourhood	0.363
1988	South Dyke Tree Nursery and Farm	City Wide	56.000
1988	Hamilton VLA Neighbourhood Park	Neighbourhood	1.555
1988	Hamilton Highway Park	Neighbourhood	7.187
1988	CN Trail	City WideTrail	12.985
1989	Garry Point Park	City Wide	74.342
1989	Shell Road Trail	City Wide Trail	
1980's	Bridgeport Industrial Park	Neighbourhood	2.590
1980's	East Richmond Neighbourhood Park	Neighbourhood	3.898
1980's	North Arm Trails	Trail	

Date	Park	Park Type	Acreage
1990s	'		
1990	T. Homma Neighbourhood Park	Neighbourhood	5.757
1990	Agassiz Neighbourhood Park	Neighbourhood	1.639
1990	Kozier Neighbourhood Park	Neighbourhood	0.777
1990	Richmond Street Neighbourhood Park	Neighbourhood	0.363
1990	Fedoruk-Kartner Park	Neighbourhood	0.823
1991	McNeely School Park	Neighbourhood	9.776
1991	Talmey Neighbourhood Park	Neighbourhood	9.911
1991	Garnet Tot Lot	Neighbourhood	0.339
1993	Wowk Neighbourhood Park	Neighbourhood	8.958
1994	No. 7 Road Pier Park	City Wide	5.545
1995	Britannnia Shipyard Park	City Wide	7.950
1996	Anderson Neighbourhood School Park	Neighbourhood	6.030
1996	Odlin Neighbourhood Park	Neighbourhood	6.333
1997	Dover Neighbourhood Park	Neighbourhood	7.992
1997	Mitchell Island Pier Park	City Wide	1.374
1997	Mitchell Island ESA	City Wide - Natural Area	1.066
1997	Terra Nova Neighbourhood Park	Neighbourhood	19.479
1997	Lang Park	Neighbourhood	0.350
1997	Great West Cannery Park (South Cove)	Neighbourhood	2.008
1997	Kilby Neighbourhood Park (Rose Garden)	Neighbourhood	0.358
1998	Richmond Skateboard Park	City Wide	0.391
1998	Terra Nova West Natural Area	City Wide - Natural Area	34.171
1998	Odlinwood Neighbourhood Park	Neighbourhood	4.909
1998	Flight Path Park (YVR)	City Wide	0.531
1998	Hamilton Community Park	Community	12.400
1998	McMath School Park	Neighbourhood	18.352
1999	South Dike Trails (Dike Rd/Gilbert Beach to Woodward Landing)	Trail	
1999	Woodward Landing Park	City Wide	6.238
1999	No 3 Rd Doggy Park	City Wide	4.131
1999	McLean Neighbourhood Park	Neighbourhood	10.725
1999	Terra Nova South Park	Neighbourhood	1.280
1999	Steveston Area Trails	Trail	
1990's	Fraserwood Park	City Wide	0.400
1990's	Lee Slough	City Wide - Natural Area	2.243
1990's	Woodwards Slough	City Wide - Natural Area	3.921

Date	Park	Park Type	Acreage
2000s			
2000	East Richmond (Hamilton, Graybar)	Trail	
2002	Odlinwood ESA	City Wide - Natural Area	1.672
2002	Toyota Park (private)	Neighbourhood	1.580
2003	MacNeill Neighbourhood School Park	Neighbourhood	14.857
2004	Imperial Landing	City Wide	6.498
2004	Terra Nova Rural Park	City Wide	63.000
2004	Birch Neighbourhood Park	Neighbourhood	1.750
2005	Garden City Community Park	Community	24.310
2005	Katsura Neighbourhood Park	Neighbourhood	1.839
2005	Paulik Neighbourhood Park	Neighbourhood	6.188
2005	Bike Terrain Park Park (acq. 1994)	City Wide	1.048
2009	Model Airplane Park	City Wide	4.126
2009	West Cambie Greenway	Trail - City Wide	2.858
2010s			
2010	Richmond Olympic Oval Site	City Wide	10.500
2010	North East Bog Forest	City Wide - Natural Area	49.312
2010	Railway Ave Rail Row	Trail / City Wide	14.700
2011	The Gardens Agricultural Park	City Wide	12.200
2011	West Cambie Neighbourhood Park	Neighbourhood	5.793
2011	Middle Arm Waterfront Park (Cambie to No 2 Rd.)	City Wide	9.980
2012	Sturgeon Banks Natural Area (Grauer)	City Wide - Natural Area	126.970
2013	7300 Elmbridge Way (Pork Chop Park)	Neighbourhood	0.720
2013	Hollybridge Canal Park	Neighbourhood	2.090
			1695.616

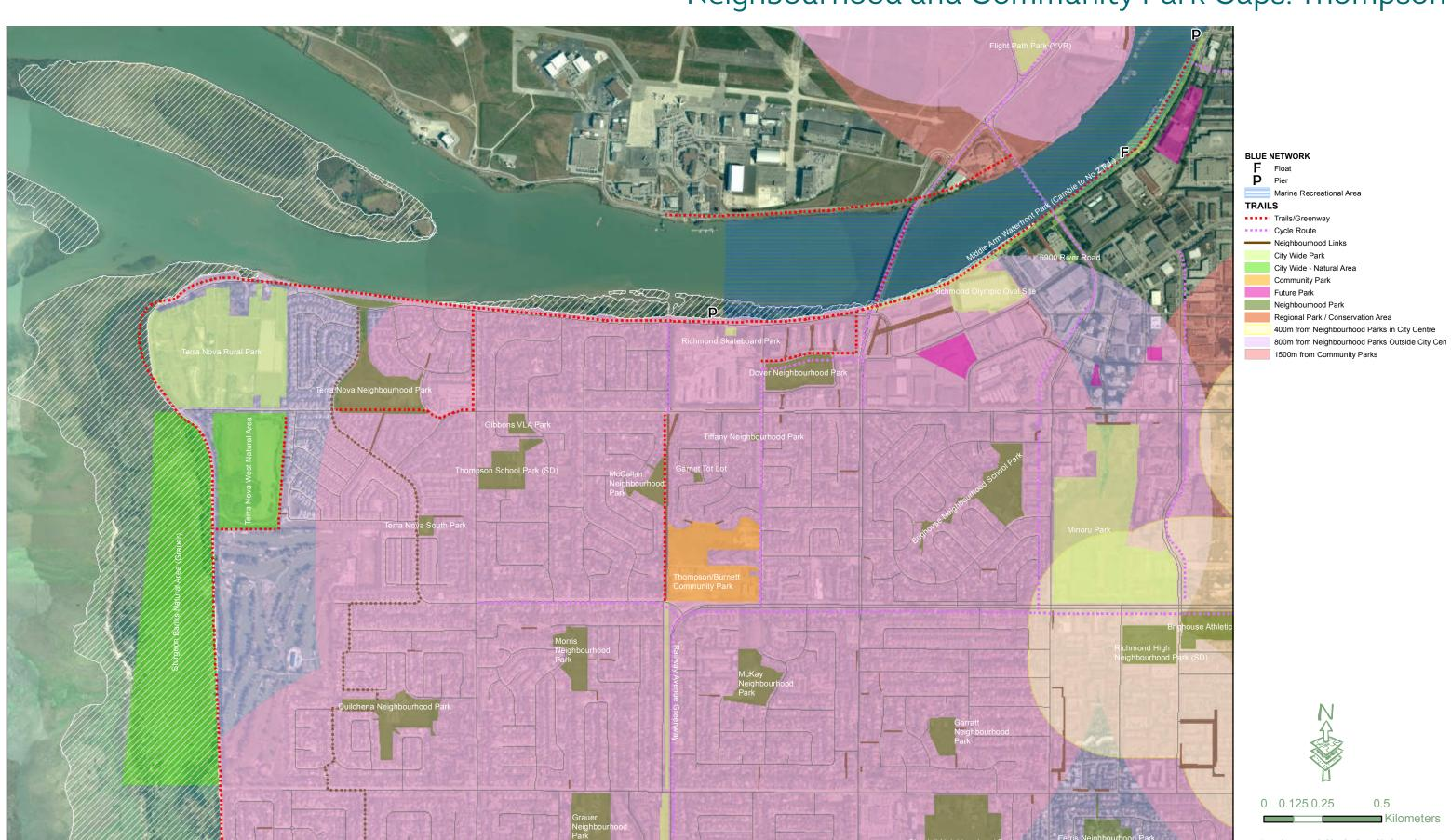
Legend		
	Other City Owned	
	Owned soley by the Richmond School District	
	Privately owned	

# Neighbourhood and Community Park Gaps: Sea Island



Base data provided by the City of Richmond.
Map created by Dillon Consulting (6/20/2012).
Projection: UTM Zone 10N - NAD 83.
Path: G:\GIS\114481 - Richmond\mxd\11x17\
Map 1 Current Open Space System\_Eric\_Edits.mx\dog 3

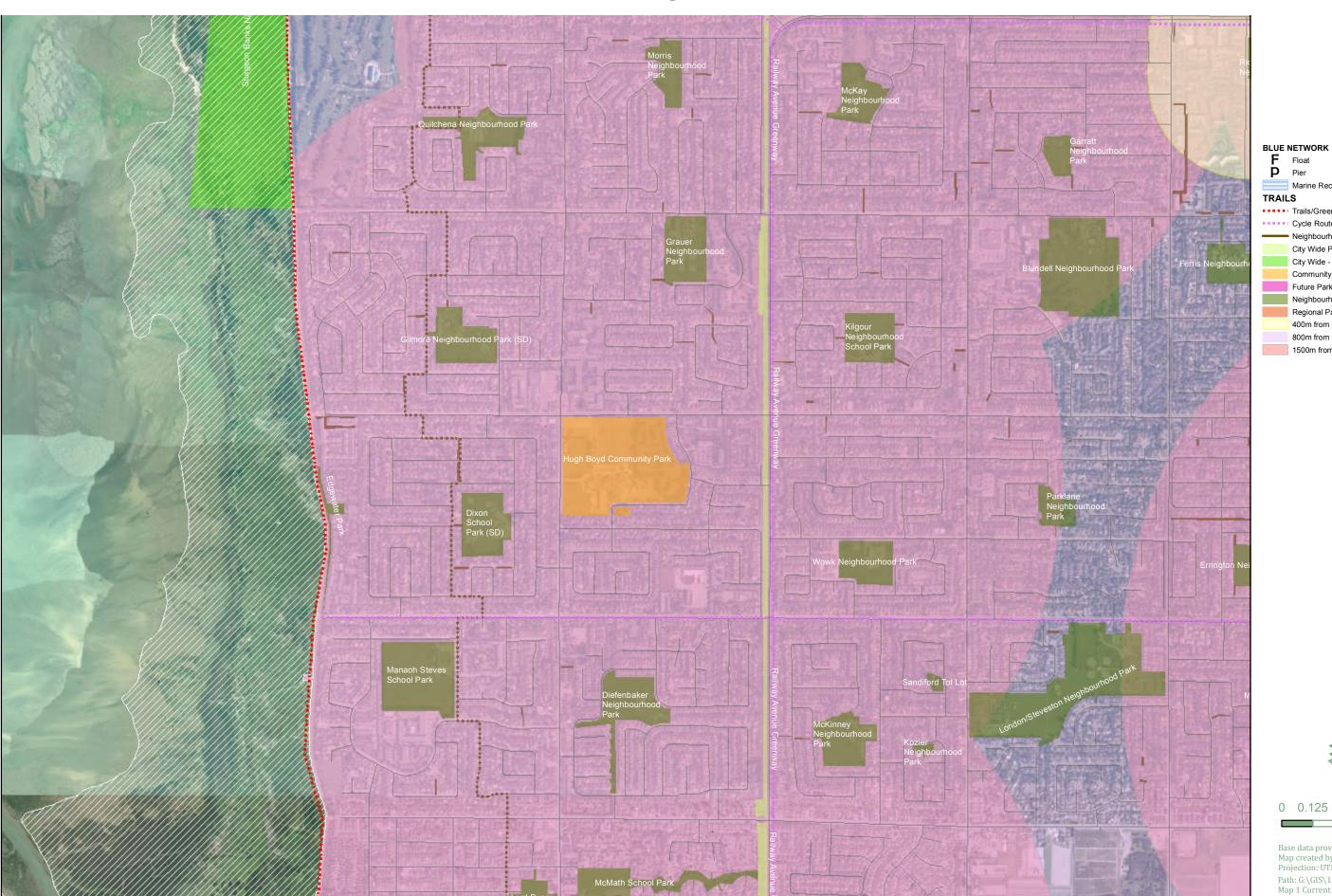
# Neighbourhood and Community Park Gaps: Thompson



0.5

Base data provided by the City of Richmond. Map created by Dillon Consulting (6/20/2012) . Projection: UTM Zone 10N - NAD 83. Path: G:\GIS\114481 - Richmond\mxd\11x17\
Map 1 Current Open Space System\_Eric\_Edits.mx\delta5

# Neighbourhood and Community Park Gaps: West Richmond





Marine Recreational Area

Cycle Route

Neighbourhood Links

City Wide Park

City Wide - Natural Area Community Park

Future Park

Neighbourhood Park

Regional Park / Conservation Area 400m from Neighbourhood Parks in City Centre

800m from Neighbourhood Parks Outside City Cen

1500m from Community Parks

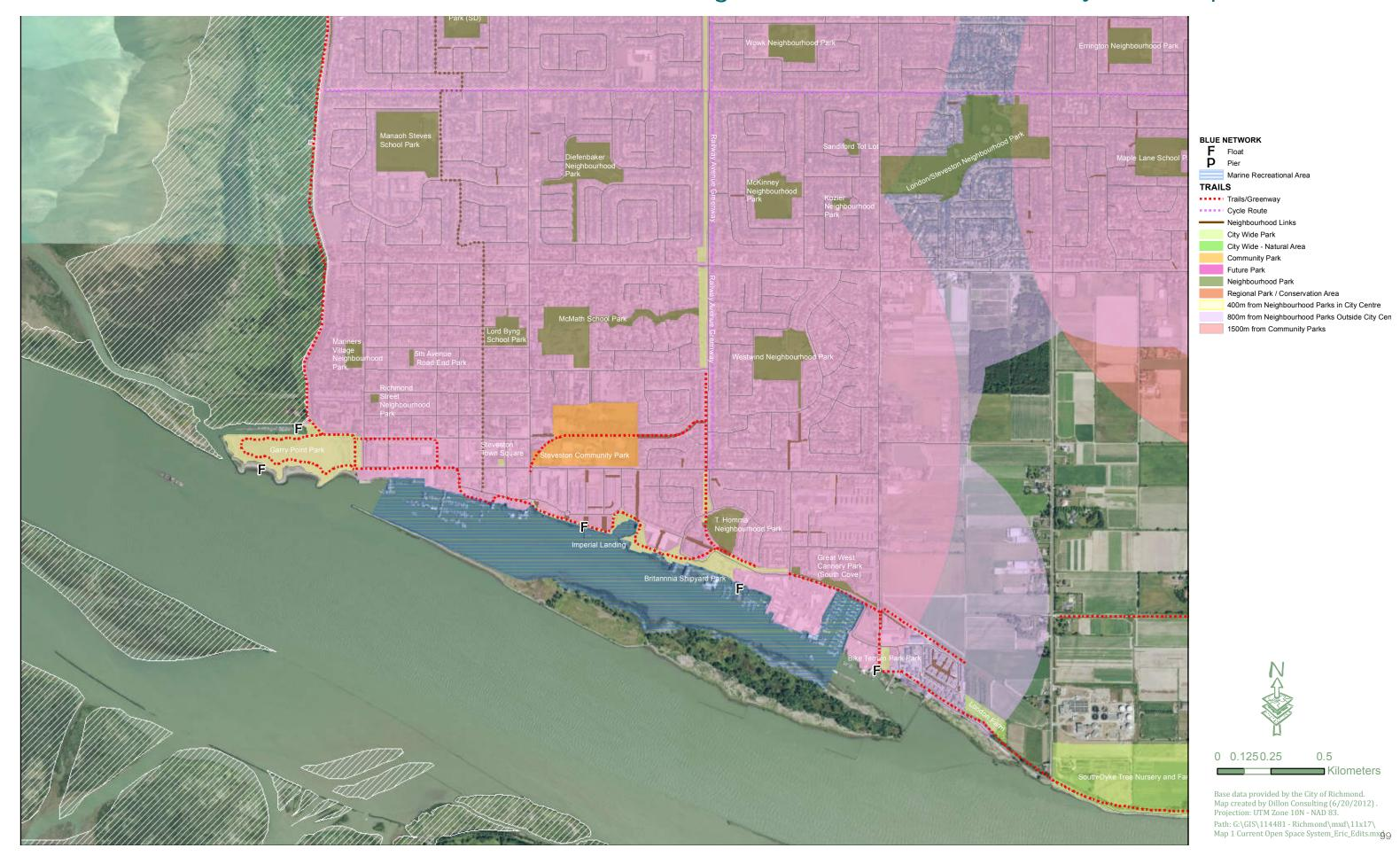


0 0.125 0.25

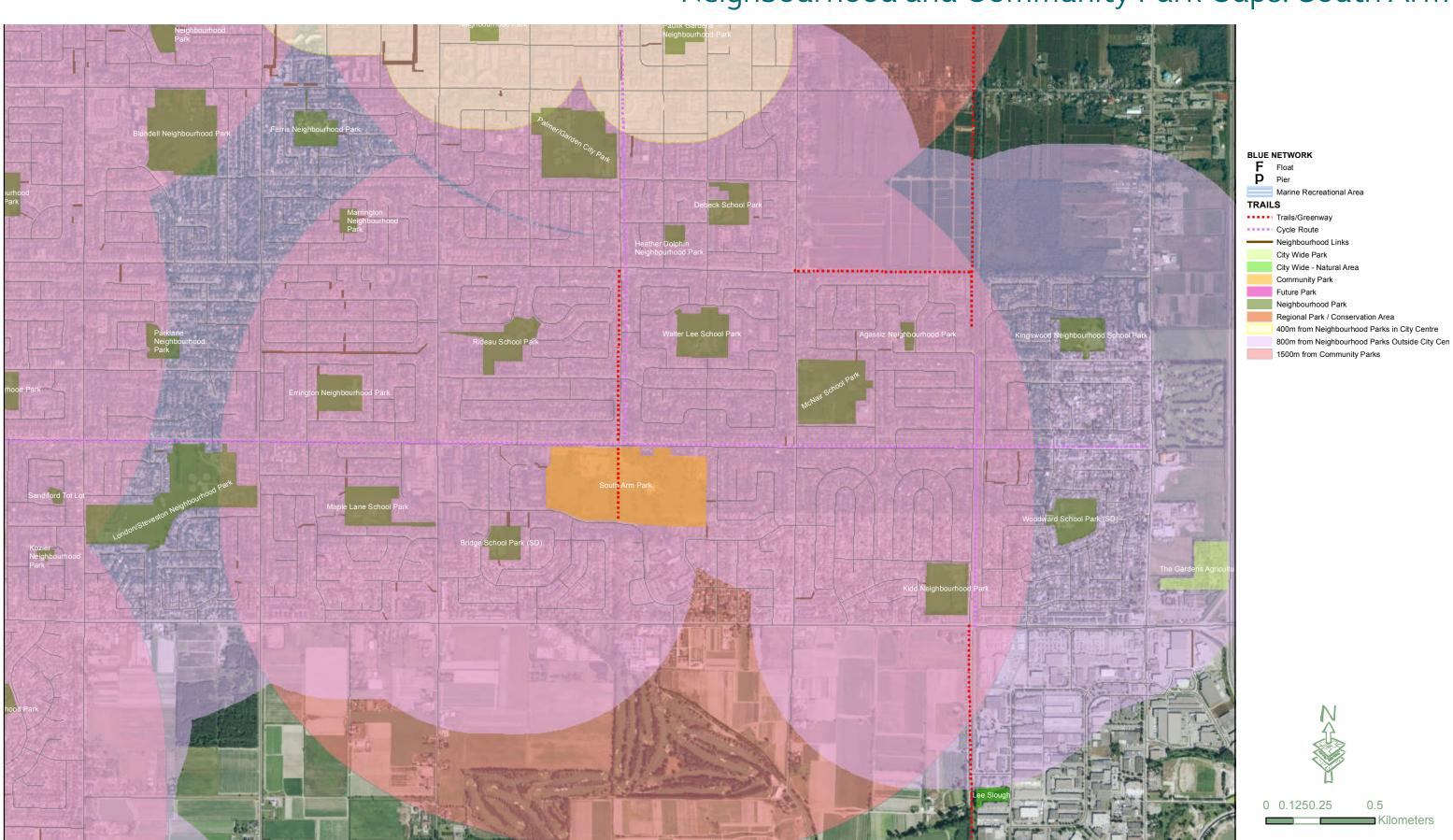
0.5 Kilometers

Base data provided by the City of Richmond. Map created by Dillon Consulting (6/20/2012). Projection: UTM Zone 10N - NAD 83. Path: G:\GIS\114481 - Richmond\mxd\11x17\ Map 1 Current Open Space System\_Eric\_Edits.mx\dg7

# Neighbourhood and Community Park Gaps: Steveston



# Neighbourhood and Community Park Gaps: South Arm

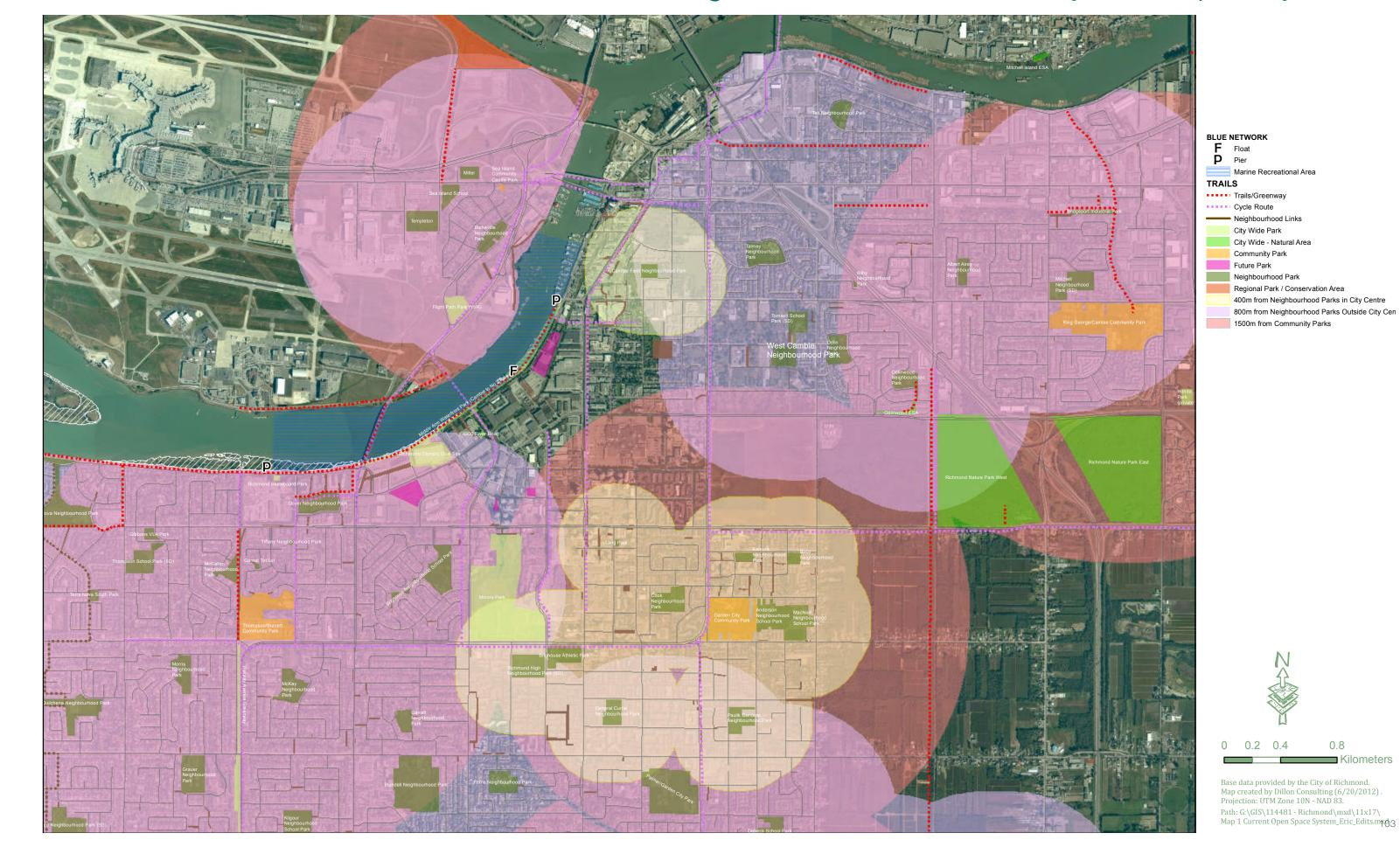


0.5

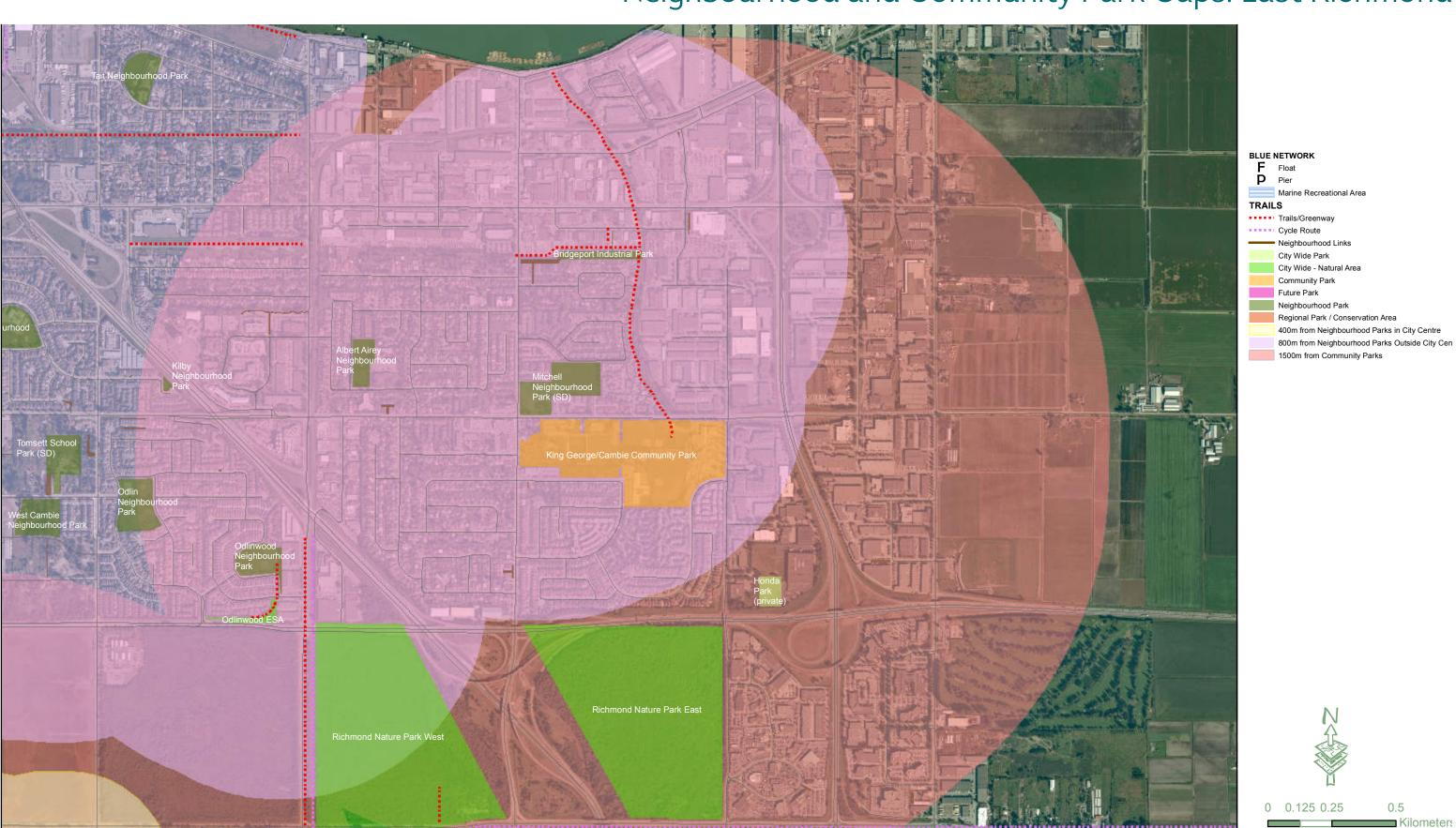
Kilometers

Base data provided by the City of Richmond. Map created by Dillon Consulting (6/20/2012) . Projection: UTM Zone 10N - NAD 83. Path: G:\GIS\114481 - Richmond\mxd\11x17\
Map 1 Current Open Space System\_Eric\_Edits.mxd1

# Neighbourhood and Community Park Gaps: City Centre

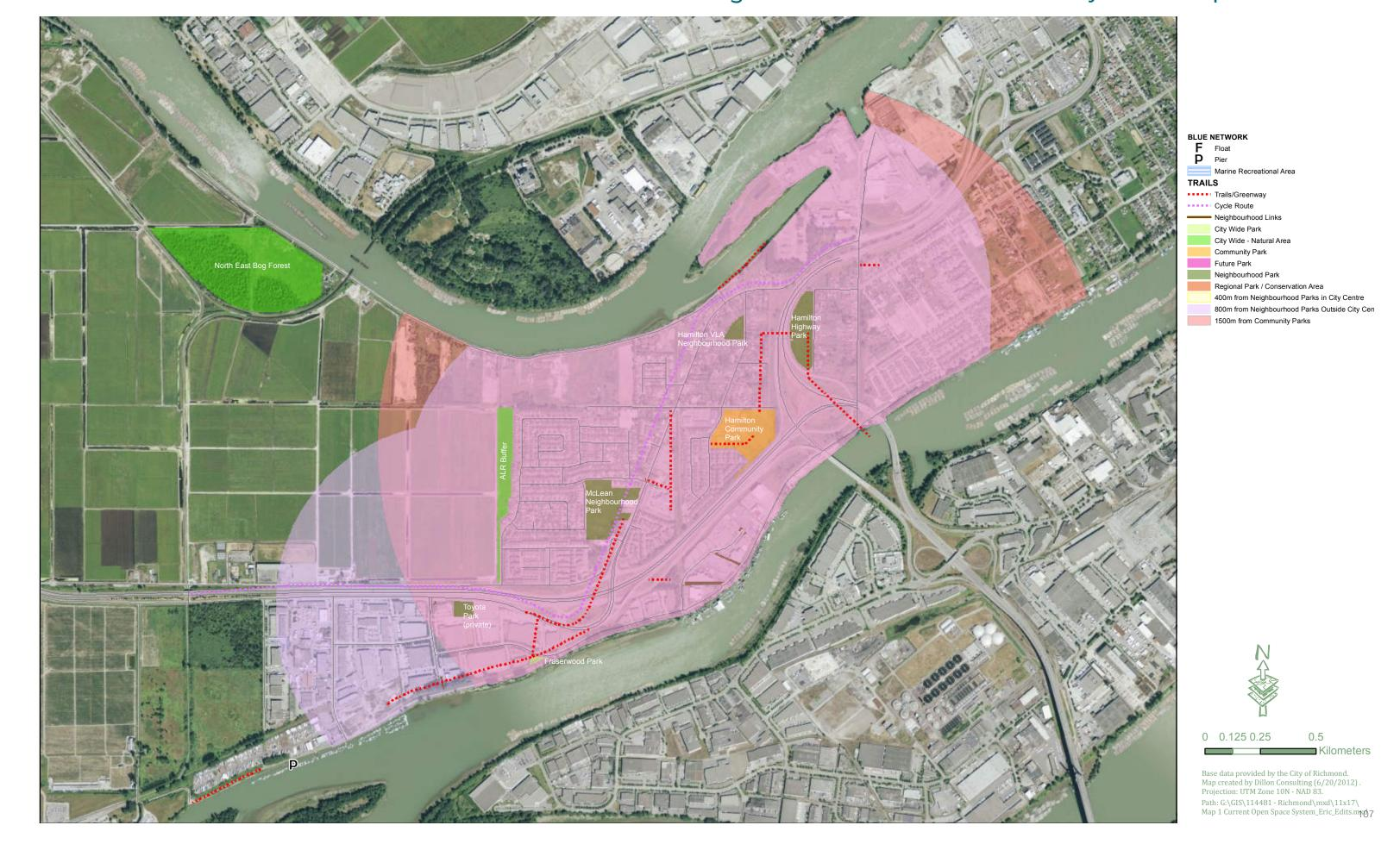


## Neighbourhood and Community Park Gaps: East Richmond

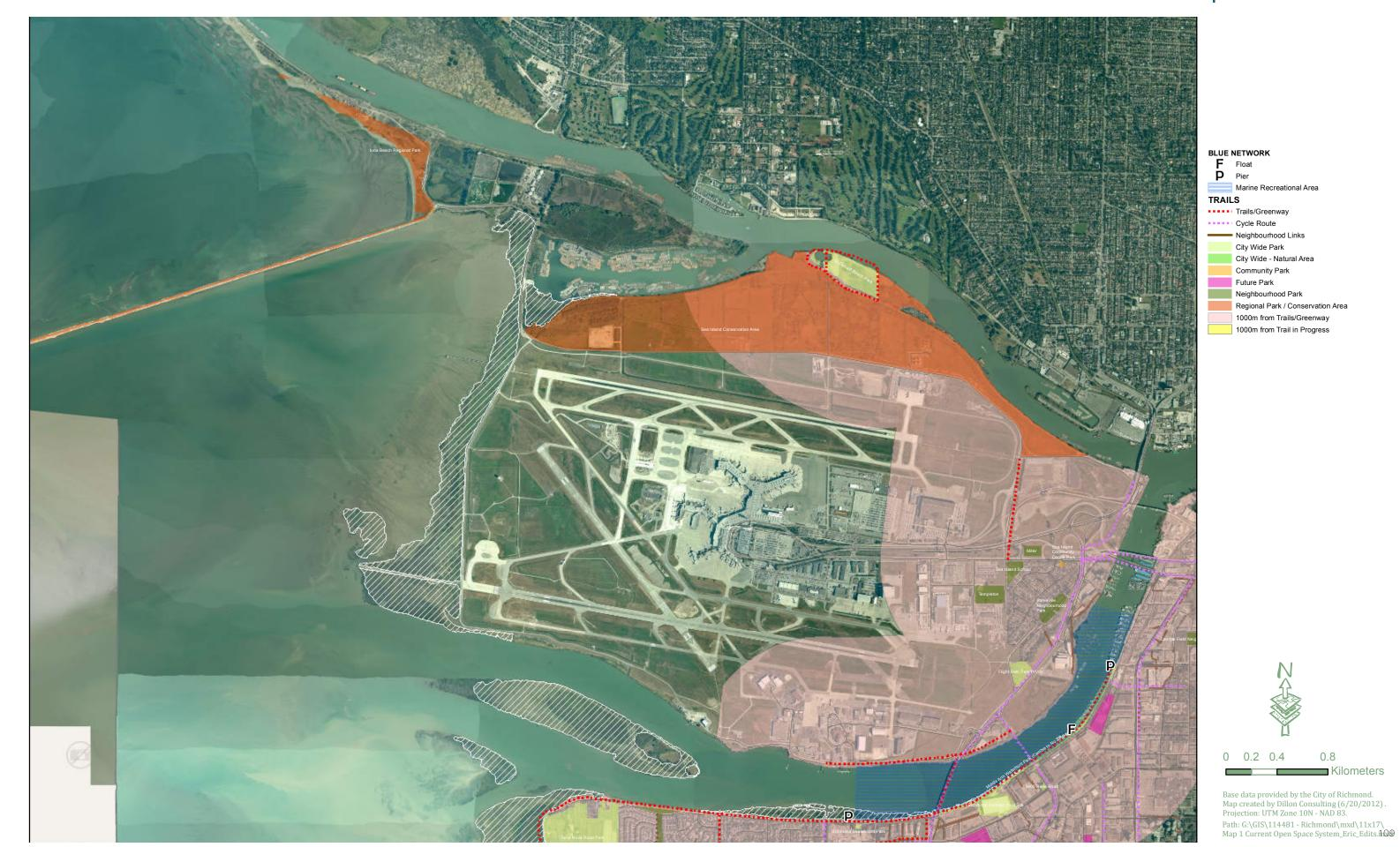


Base data provided by the City of Richmond. Map created by Dillon Consulting (6/20/2012). Projection: UTM Zone 10N - NAD 83. Path: G:\GIS\114481 - Richmond\mxd\11x17\ Map 1 Current Open Space System\_Eric\_Edits.mx65

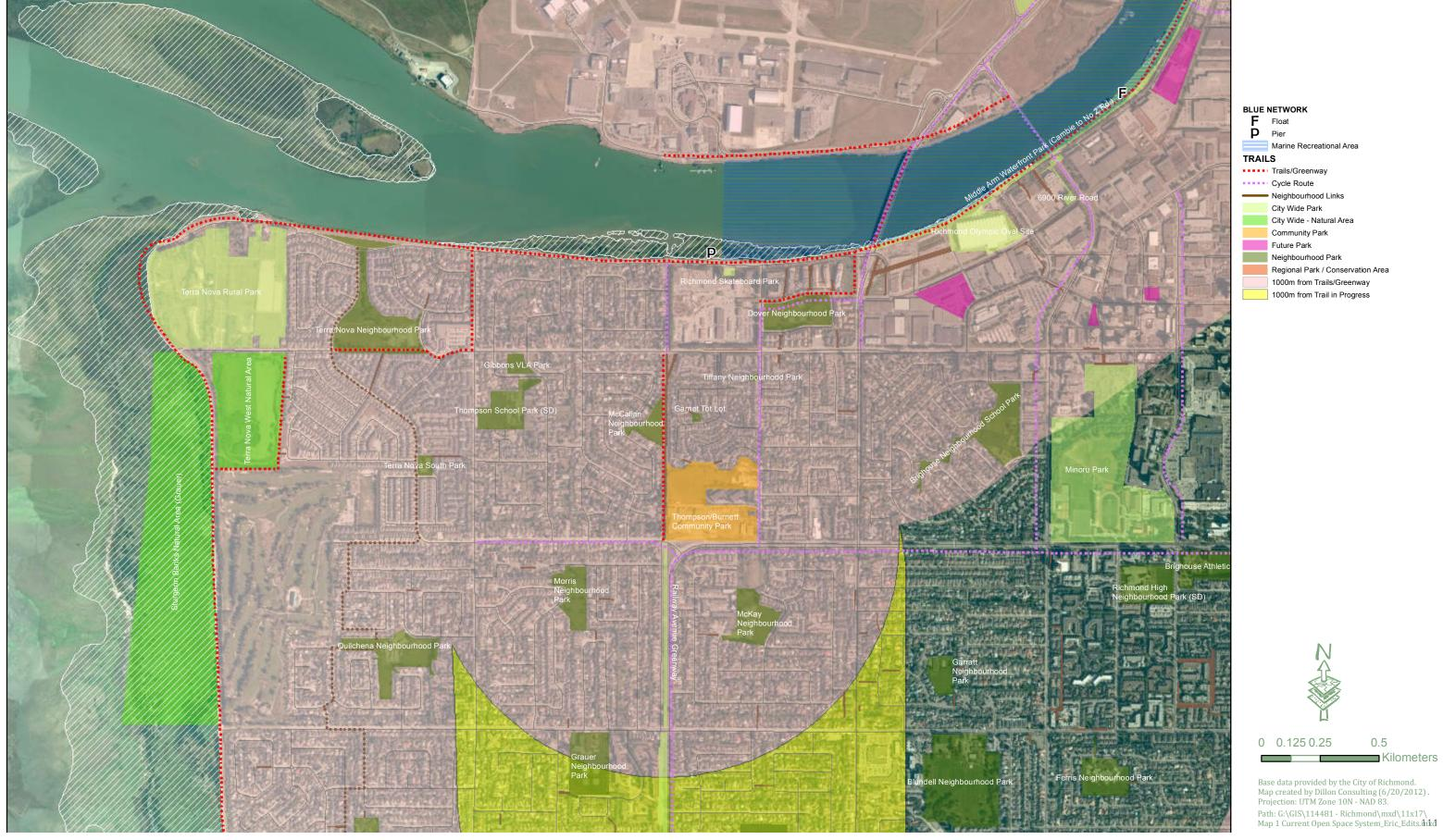
# Neighbourhood and Community Park Gaps: Hamilton



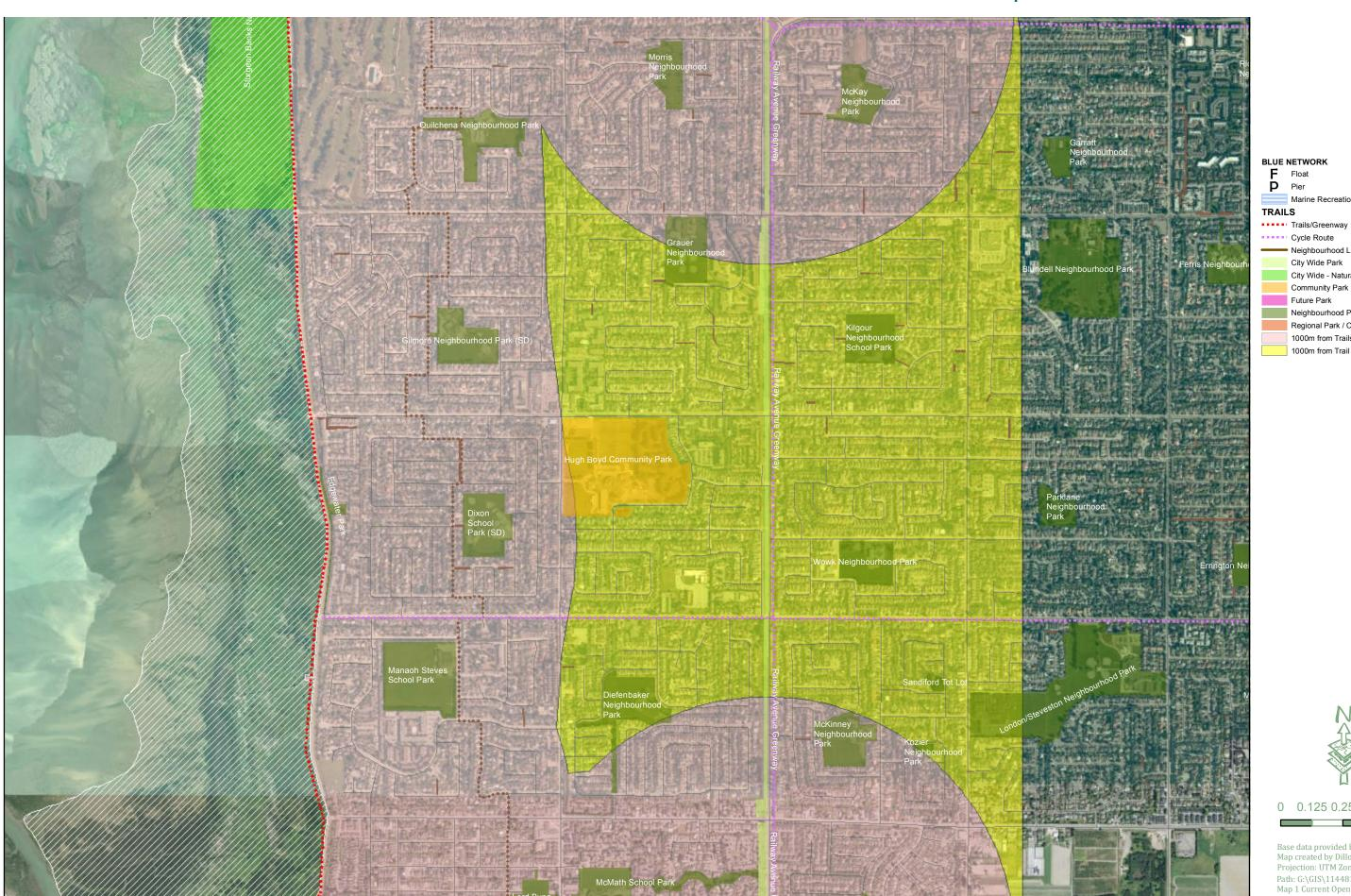
# Trails Service Areas & Gaps: Sea Island



## Trails Service Areas & Gaps: Middle Arm / West Dyke



# Trails Service Areas & Gaps: West Richmond / West Dyke



#### **BLUE NETWORK**

Marine Recreational Area

Cycle Route

Neighbourhood Links City Wide Park

City Wide - Natural Area Community Park

Future Park

Neighbourhood Park Regional Park / Conservation Area

1000m from Trails/Greenway

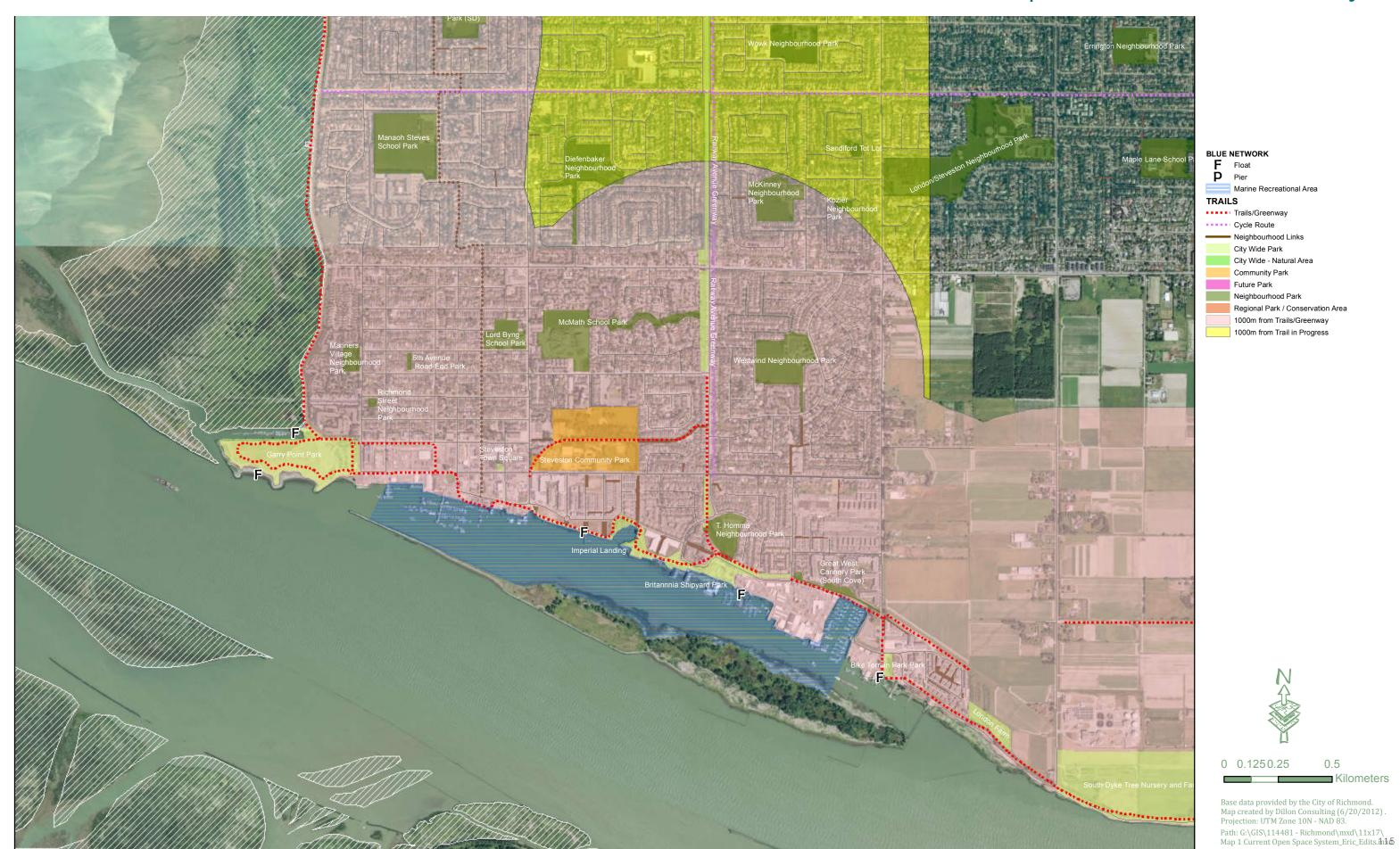
1000m from Trail in Progress



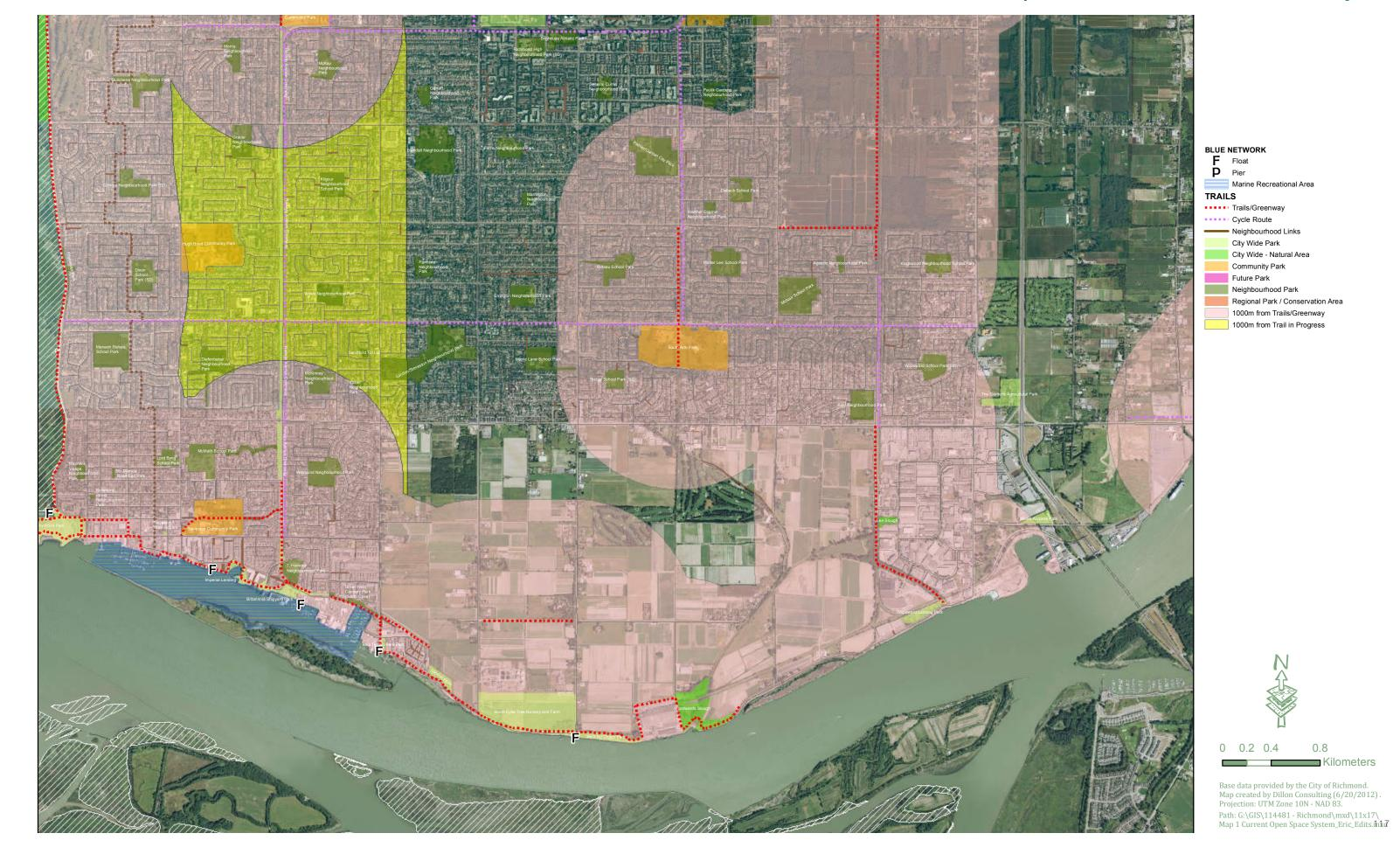
0.5 Kilometers

Base data provided by the City of Richmond. Map created by Dillon Consulting (6/20/2012). Projection: UTM Zone 10N - NAD 83. Path: G:\GIS\114481 - Richmond\mxd\11x17\
Map 1 Current Open Space System\_Eric\_Edits.mxd3

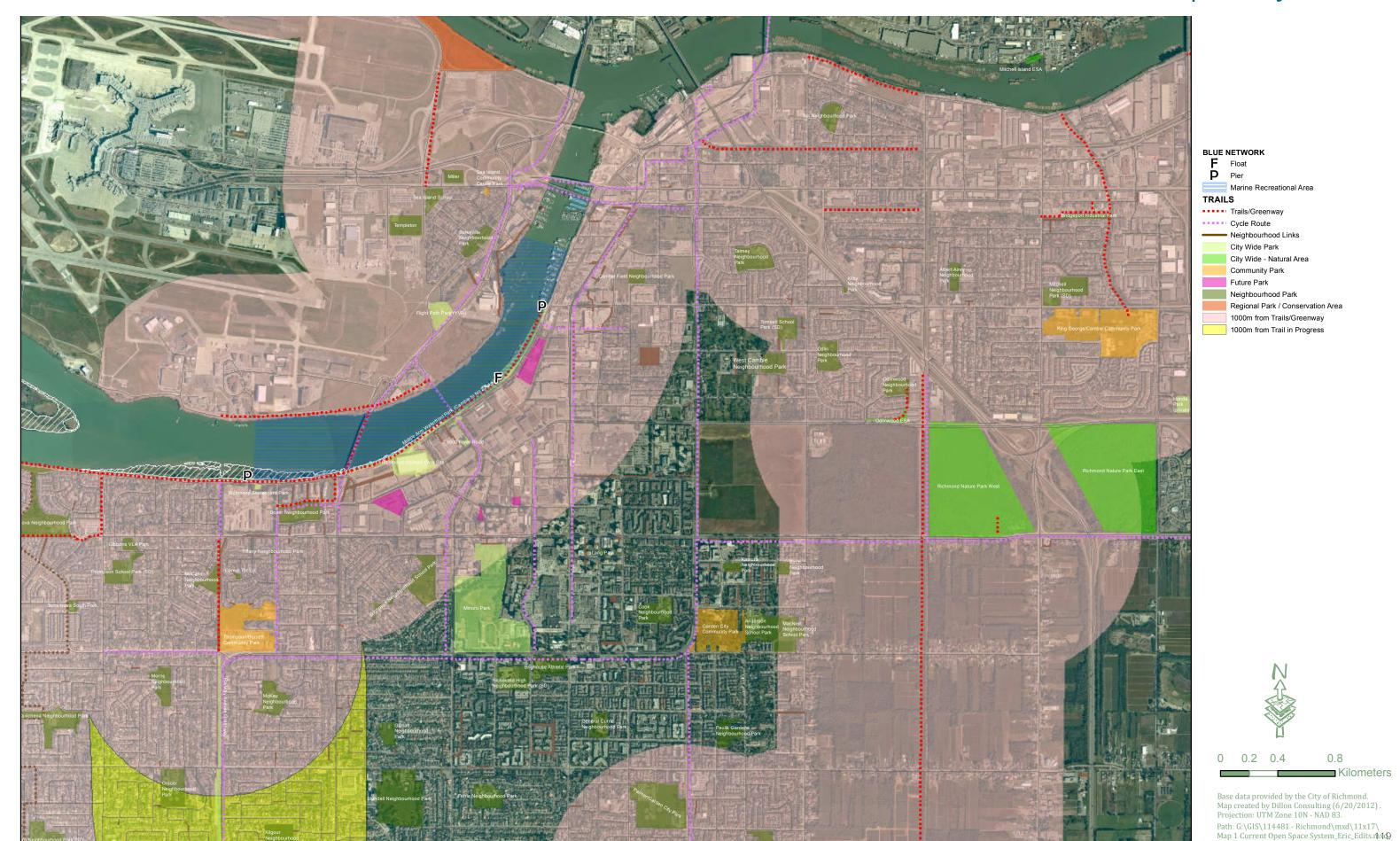
## Trails Service Areas & Gaps: Steveston / South Dyke



## Trails Service Areas & Gaps: South Arm / South Dyke



## Trails Service Areas & Gaps: City Centre



#### Trails Service Areas & Gaps: East Richmond / Hamilton

